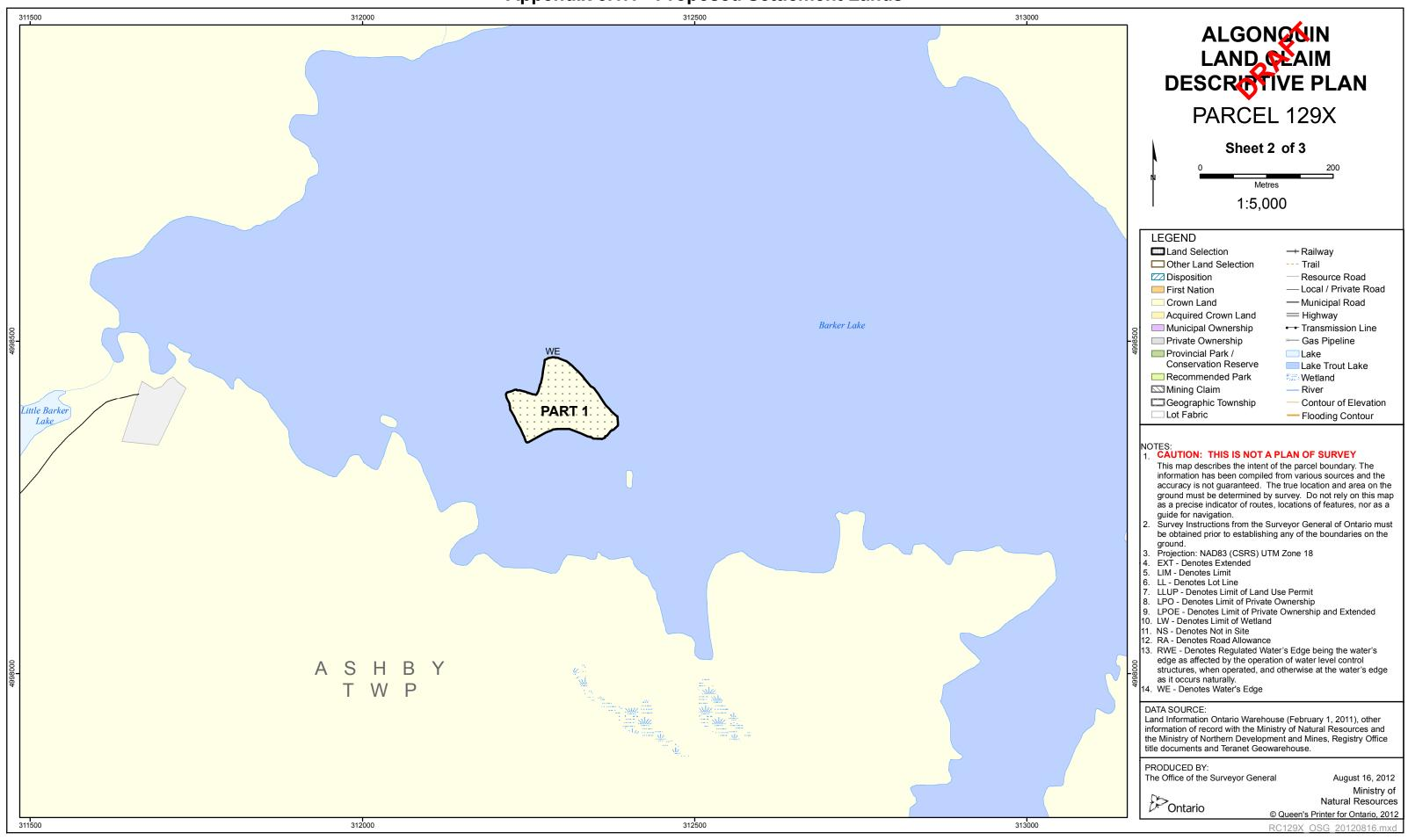



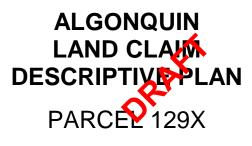
Ministry of Natural Resources © Queen's Printer for Ontario, 2012 Region3 z18 Key Maps.mxd

1,500



PART SCHEDULE											
			Area Included	Area Not Included							
Part #	Description	Area (ha)	(ha)	(ha)	Action		Comments				
PART 1	Unpatented Crown Land	1.2	1.2		Patent						
Total Area (ha)		1.2	1.2	0.0							
Total Area (ac)		3.0	3.0	0.0							





SHEET 3 of 3

NOTE: Total Area as shown is the sum of areas of all parts, including those < 0.1 ha.

PRODUCED BY: The Office of the Surveyor General

Ontario

August 16, 2012

Ministry of Natural Resources © Queen's Printer for Ontario, 2012

RC129X_PartSchedule.xls

Stakeholder Activities in Parcel 129X

Activity	Description	Status	Size of Area (ac)	Percent of Area Affected (%)
Bait Harvest Area	BA0034	Active	3.0	< 0.1
Bear Management Area	TW-61-014	Active	3.0	< 0.1
Certificate of Approval	None known			
Conservation Authority	None			
Extractable Aggregate	None			
Forest Management Unit	None			
Land Use Permit	None			
Lease	None			
Licence of Occupation	None			
Mining Claim	None			
Mining Lease	None			
Research Plot	None			
Resident Trapper	None			
Seed Area	None			
Trail	None			
Trapline Area	TW020	Active	3.0	< 0.1
Wind Power Application	None			

The information included in this table is based on the best information as of August 1, 2013. Information may be subject to change.